Birdwatching in Brisbane

South-east Queensland is one of Australia's biodiversity hotspots. At the time of printing, 395 of Australia's bird species have been recorded in Brisbane (>40% of the Australian total species). This diversity is due to the subtropical location and wide variety of habitats including beaches, wetlands, grasslands, woodland, mangroves, rainforest and large freshwater dams and lakes.



TIP: Many birds are more active and vocal in the first few hours after sunrise. This can be a good time to go birding.

TIP: It is useful to get to know the calls of birds, particularly the common species. There are phone apps available with bird calls which may be of assistance. Approach birds quietly, watching their behaviour. Do not approach nests as nesting birds may permanently leave their nests if disturbed.



TIP: Shorebird roosts are best visited at high tide when the birds are unable to feed. At low tide, shorebirds spread out to feed on mud flats and can be difficult to identify. Many of our shorebirds are only present during summer.



SHARE: Please upload your sighting lists to an online database (https://ebird.org/australia/home or https:// birdata.birdlife.org.au/home) to help with conservation and management of Australia's native birds.



RESOURCES: Use binoculars and have a field guide or phone app available (some apps include bird calls and/ or photographs). A telescope is useful for shorebirds and at large water bodies. For general birdwatching tips and resources see www.birdsqueensland.org.au



SAFETY: Brisbane has a subtropical climate. Sun protection is essential while bird watching at any time of the year. Wear protective clothing including a hat and suitable footwear and carry sunscreen, insect repellent and water at all times. Be aware of the terrain and be mindful of other creatures which share it.

Descriptions provide location addresses, UBD reference numbers if available, GPS coordinates and a list of interesting species that occur at the site depending on the time of the year. Species lists were compiled using data from eBird https://ebird.org/australia/home and with input from local birders. Migratory species are marked with an * and can be seen on a seasonal basis (some are summer visitors and others are winter visitors so check your field guide). Other birds (e.g. some honeyeaters) are nomadic although can be seen in small numbers most of the year. Bird names used here generally follow the latest IOC recommendations and may differ from some field guides.

Common Brisbane Birds

These birds are often observed (in suitable habitats) at most sites in the Brisbane area and are not included in individual site descriptions: Maned (Australian Wood) Duck, Pacific Black Duck, Australian Brushturkey, Australian White Ibis, Masked Lapwing, Rock Dove (Feral Pigeon), Spotted Dove, Crested Pigeon, Laughing Kookaburra, Galah, Sulphur-crested Cockatoo, Rainbow Lorikeet, Brown Honeyeater, Blue-faced Honeyeater, Noisy Miner, Grey Butcherbird, Pied Butcherbird, Australian Magpie, Pied Currawong, Australasian Figbird, Willie Wagtail, Magpie-lark, Torresian Crow, Welcome Swallow, Common Myna.

Brisbane City Council information

Brochures for some sites are available online from the Brisbane City Council at https://www.brisbane.qld.gov.au/clean-and-green/natural-environment-andwater/bushland-reserves or from some Council Ward Offices and Libraries.

Council also has a Mobility site and provides other disability information.

For more information call Council on 07 3403 8888 or visit the website at www.brisbane.qld.gov.au.

Other Information:

Public Transport may be available to some sites in this brochure. Please visit https://translink.com.au/ or download the free TransLink app to explore routes, timetables and your transport options.

Birds Queensland

Birds Queensland is a non-profit, voluntary organisation which promotes the appreciation, conservation and scientific study of Australian birds especially Queensland species.

Activities include:

Monthly meetings with interesting speakers from February to December.
Walks and camps to see, enjoy and learn about birds.
Citizen science projects to survey birds.
Conducting promotional and educational activities.
Raising funds for scientific bird research.
Publishing a monthly newsletter and a scientific journal.
Working with other conservation groups to conserve birds and habitat.

These activities are open to all members. Non-members are also welcome.

Birds Queensland meets monthly (except January) at 7.30 p.m. usually on the first Thursday of each month. Details of the date, location, speakers and topics can be found on our website https://birdsqueensland.org.au/


The Birds Queensland website contains additional information about many of the sites in this brochure as well as about birds and bird watching. Please take a little time to explore it.

For more information about Birds Queensland contact: The Secretary, Birds Queensland, PO Box 3784, South Brisbane, Qld 4101 or secretary@birdsqueensland.org.au



Birds Queensland is the registered trading name of the Queensland Ornithological Society Incorporated ABN 43 891 564 740

Acknowledgements: Bird Places of Brisbane Project Team Photographs: Background Image Stretton Recreative Reserve (Site 37b) - Rodney Appleby, Galah - Paul Jensen, Scaly-breasted, Lorikeet - Vernon Kretschmann, Pale-headed Rosella - Peter Storer. Map: Brisbane City Council Spatial Information Services



Proudly brought to you by Birds Queensland



Inner City

1 City Botanic Gardens

Alice Street, Brisbane 4000 | UBD 4 R8 GPS -27.4746, 153.0297

The inner-city gardens are accessible from several points. Paved paths, playgrounds, cafes, parkland, gardens, mangroves. Hardhead, Buff-banded Rail, Dusky Moorhen, Australasian Swamphen, Bush Stone-curlew, Scaly-breasted Lorikeet. Tree Martin.

North

🛨 2 Kedron Brook Wetlands

Albert Bishop Park, Hedley Ave, Nundah 4012 UBD 140 Q4 GPS -27.3988, 153.0809

Flat paved track along canal shared with cyclists. Playground. Saltmarsh, grassland, mangroves, wetland, Take insect repellent, Black Swan, Chestnut Teal, Royal Spoonbill, Great Egret, White-faced Heron, Whistling and Black-shouldered Kite, Swamp Harrier, Pied Stilt, Red-necked Avocet, Black-fronted Dotterel, Sharp-tailed Sandpiper*, Eastern Grass Owl, Mangrove Honeyeater, Mangrove Gerygone, Tawny Grassbird, Golden-headed Cisticola, Chestnut-breasted Mannikin, Australian Pipit.

3 Boondall Wetlands

📶 🕾 🔟 🖬 & 🕻 🚺 🐼

11 & P &

Paperbark Drive, Boondall 4034 | UBD 111 C14 GPS -27.3405, 153.0786 Paved and unpaved tracks. Bird hide, visitor centre. See BCC Boondall Wetlands track map and Birds of Boondall brochure available at the Visitor Centre. Mangroves, saltmarsh, freshwater wetland, woodland, grassland. Take insect repellent. Shining Bronze Cuckoo, Tawny Frogmouth, Sacred, Forest and Torresian Kingfisher, Superb, Variegated and Red-backed Fairywren, Scarlet Myzomela (Honeyeater).

4 Nudgee Beach & Tabbil-ban dhagun Boardwalk

O'Quinn Street, Nudgee Beach 4014 | UBD 111 M15 GPS -27.3430, 153.0995

Formed unpaved tracks and boardwalk through the mangroves. Bird hide, playground. See BCC Boondall Wetlands track map. Mudflats, mangroves, saltmarsh. Take insect repellent. Striated Heron, White-faced Heron, Osprey, Brahminy Kite, Pacific Golden Plover*, Bar-tailed Godwit*, Eurasian Whimbrel*, Far Eastern Curlew*, Australian Tern, Torresian Kingfisher, Rainbow Bee-eater, Mangrove Honeyeater, Mangrove Gerygone.

🛨 5 Dowse Lagoon

11 & C P 🗞 **1** 7

Second Lagoon Reserve, Brighton Street, Sandgate 4017 UBD 110 P3 GPS -27.3140, 153.0629

Paved walking track. Bird hide, viewing platforms. Grassland, open woodland, lake. Magpie Goose, Wandering Whistling Duck, Cotton Pygmy Goose, Grey Teal, Hardhead, Australasian Grebe, Glossy Ibis, Intermediate Egret, Little Black and Great Cormorant, Eurasian Coot, Latham's Snipe*, Whiskered Tern, Little Corella, Superb Fairywren.

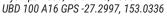
6 Deagon Wetlands and Third Lagoon Reserve



a) Deagon Wetlands – Bracken Ridge Road, Sandgate 4017 UBD 110 H1 GPS -27.3182, 153.0552 b) Third Lagoon – Baskerville Street, Brighton 4017 UBD 100 J20 GPS -27.3097, 153.0555 Paved and unpaved formed tracks. Bird hide. Wetlands, woodland. Magpie Goose, Brown Goshawk, Pacific Koel*, Fan-tailed Cuckoo, Brush Cuckoo*, Forest Kingfisher, Rainbow Bee-eater, Red-backed Fairywren, Scarlet Myzomela (Honeyeater), White-throated Gerygone, Silvereye, Mistletoebird.

+ 7 Tinchi Tamba Wetlands Reserve

Wvampa Road, Bald Hills, 4036



Paved and unpaved formed tracks, boardwalk, bird hide, boat ramp. See BCC Tinchi Tamba track map. River estuary, mangroves, saltmarsh, mud flats, woodland. Take insect repellent. Chestnut Teal, Straw-necked Ibis, Striated Heron, White-faced Heron, Whistling Kite, White-bellied Sea Eagle, Red-capped Plover, Far Eastern Curlew*, Marsh Sandpiper*, Caspian Tern, Bar-shouldered Dove, Shining Bronze Cuckoo, Brush Cuckoo*, Oriental Dollarbird*, Rainbow Bee-eater, Pale-headed Rosella, Variegated, Superb and Red-backed Fairvwren, Yellow-faced Honeyeater, Mangrove Honeyeater, Mangrove Gerygone, White-breasted Woodswallow, Rufous Shrikethrush, Rufous and Grey Fantail, Australian Reed Warbler

8 Canterbury Park & **Barungwarra Bushland Reserve**



& B B B S

14

Feuerriegel Road, Bald Hills 4036 | UBD 99 G19 GPS -27.3063, 153.0077 Paved tracks. Grassland, parkland, wetlands, lake, mangroves. Adjacent to South Pine River. Black Swan, Great and Intermediate Egret, Brahminy Kite,

White-bellied Sea Eagle, Rainbow Bee-eater, Little Corella, Pale-headed Rosella.

9 Raven Street Reserve



Downfall Creek Bushland Centre, 815 Rode Road, Chermside West 4032 UBD 119 F16 GPS -27.3896. 153.0048

Paved and unpaved formed tracks, some hilly. See BCC Chermside Hills Reserves track map. Visitor centre, playground, woodland, riparian vegetation. Australian Boobook, Rainbow Bee-eater, Scaly-breasted Lorikeet, Scarlet Myzomela (Honeyeater), Noisy Friarbird, White-throated Honeyeater, Striated Pardalote, Australian Golden Whistler, Olive-backed Oriole, Spangled Drongo, Grey Fantail, Eastern Yellow Robin.

10 Downfall Creek (Marchant Park & 7th Brigade Park)



Murphy Road, Chermside 4032 | UBD 120 A10 GPS -27.3782, 153.0338 Paved and unpaved formed tracks. Large playground. Parkland, woodland, riparian vegetation. Best on southern side of creek. Bush Stone-curlew, Variegated Fairy-wren, Little Corella, Scaly-breasted Lorikeet, Striated Pardalote, Rufous Whistler.

11 Banks Street Reserve



Creek Avenue, Ashgrove 4060 | UBD 139 B17 GPS -27.4372, 152.9964 Paved, unpaved formed and unformed tracks. Woodland, remnant rainforest, riparian vegetation along Enoggera Creek. Most productive is southern section along the creek and surrounds including revegetation area. Royal Spoonbill, Brown Goshawk, Lewin's Rail, Pale-vented Bush-hen, Rose-crowned Fruit Dove, Oriental Dollarbird*, Variegated Fairywren, Olive-backed Oriole, Spectacled

12 Ross Road Parklands

Monarch.

P Ross Road, Upper Kedron, 4055 | UBD 137 A10 GPS -27.42055, 152.9101 Access at end of Ross Road. Unformed tracks and mowed paths. Three dams. Extensive replanting of native vegetation. Brown Quail, Brown Goshawk, Lewin's Rail, Pale-vented Bush-hen, Brown Cuckoo-Dove, Topknot Pigeon, Pheasant Coucal, Azure Kingfisher, Restless Flycatcher.

llest

13 Mt Coot-tha Botanic Gardens



Mt Coot-tha Road, Toowong, 4066 | UBD 158 L13 GPS -27.4759, 152.9775

Paved paths. Café, Information Centre, herbarium, library, planetarium. Map available at Information Centre. Landscaped gardens and lakes. Hardhead, Australasian Grebe, Little Black and Little Pied Cormorant, Bush Stone-curlew, Scalv-breasted Lorikeet.

Mt Coot-tha Reserve (Mt Coot-tha Forest) - Sites 14-16 are similar in habitat and species. See Brisbane City Council (BCC) Mt Coot-tha Forest track map on the BCC website.

14 J C Slaughter Falls



Sir Samuel Griffith Drive, Mt Coot-tha, 4066 UBD 158 H12 GPS -27.4743, 152.9649

Unpaved formed and unformed tracks. Parkland, woodland, riparian vegetation, Powerful Owl, Pale-headed Rosella, Australian King Parrot, White-throated Treecreeper, White-throated Honeyeater, White-browed and Large-billed Scrubwren, Brown Thornbill, Eastern Whipbird, Spangled Drongo, Leaden Flycatcher.

15 Simpson Falls

□ == 0 == 0

Sir Samuel Griffith Dve, Mt Coot-tha, 4066 | UBD 158 F9 GPS -27.4660, 152.9649 Unpaved formed and unformed tracks. Woodland, riparian vegetation. Australian King Parrot, Scaly-breasted Lorikeet, Yellow-faced Honeveater. Lewin's Honeyeater, Spotted Pardalote*, Eastern Whipbird, Grey Fantail.

16 Gap Creek Reserve

[∩] Ŧ+]∭ İII & [8] & [9] &

Gap Creek Road, Mt Coot-tha, 4066 | UBD 157 H15 GPS -27.4787, 152.9283 Unformed tracks, shared with off-road cyclists. Woodland, riparian vegetation. Channel-billed Cuckoo*, Fan-tailed Cuckoo, White-throated Treecreeper, Noisy Friarbird, Scarlet Myzomela (Honeyeater), Brown Thornbill, Eastern Whipbird, Common Cicadabird, Rufous and Australian Golden Whistler, Grey Shrikethrush.

D'Aquilar National Park – Sites 17-21 are in extensive bushland area to the north-west of Brisbane. Some non-Brisbane areas included. Refer South D'Aquilar National Park track map. Check this website for any Park Alerts and further site information - https://parks.des.gld.gov.au/park-alerts

+ 17 Walkabout Creek – Araucaria Track

Walkabout Creek Discovery Centre, 60 Mt Nebo Road, The Gap, 4061 UBD 137 G18 GPS -27.4416, 152.9267

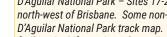
Facilities only at the Discovery Centre. Unpaved formed and unformed tracks. Discovery Centre, café, small zoo. Woodland, lake, rainforest. Hardhead, Australasian Grebe, Painted Buttonguail, Bush Stone-curlew, Comb-crested Jacana, Peaceful Dove, Pacific Koel*, Shining Bronze Cuckoo, Forest Kingfisher, Variegated Fairywren, Little Lorikeet, White-naped Honeyeater, Bell Miner, White-browed Scrubwren, Eastern Whipbird, Common Cicadabird, Varied Triller, Rose Robin*. Red-browed Finch.

18 Bellbird Grove



Off Mt Nebo Rd, Enoggera Reservoir, 4520 | UBD 136 P7 GPS -27.43145, 152.8972

Heading to Mt Nebo, entrance is on the right approximately 4km from Walkabout Creek. Unformed tracks. Mountain bikes allowed on some shared trails - see Department of Environment and Science website. Woodland, riparian vegetation. Little Bronze Cuckoo, White-throated Gerygone, Brown and Buff-rumped Thornbill, Spotted Quail-thrush on ridges, Spectacled Monarch, Rose Robin*.



19 Jolly's Lookout

💼 🕂 📖 👬 🕹 🛄 🖪

Mt Nebo Road, Jolly's Lookout 4520 | UBD 135 M1 GP -27.4000, 152.8070 Entrance is on the left-hand side approximately 16km from Walkabout Creek. There are two tracks - shorter Egernia Circuit and longer Thylogale Track. Birds can also be seen in the picnic area. Formed unpaved tracks, some steps. Woodland, rainforest. White-throated Treecreeper, Bell Miner, Largebilled Scrubwren, Brown Gerygone, Brown Thornbill, Australian Golden Whistler, Rufous and Grey Fantail, Black-faced and Spectacled Monarchs.

20 Boombana

Mt Nebo Road, Mt Nebo 4520 | UBD 135 J1 GPS -27.4018, 152.7926

Entrance is on the left-hand side approximately 17km from Walkabout Creek. Formed unpaved track (Pitta Circuit) with boardwalk around large fig. No steps on circuit. Rainforest and wet sclerophyll forest. Brown Cuckoo-Dove, Wompoo Fruit Dove, Crimson Rosella, Green Catbird, Scarlet Myzomela (Honeyeater), Yellow-faced Honeyeater, Lewin's Honeyeater, Spotted Pardalote, Yellow-throated and Large-billed Scrubwren, Brown Gerygone, Brown Thornbill, Australian Golden Whistler, Grev Fantail, Eastern Yellow Robin,

🛨 21 D'Aguilar National Park - Maiala

Mt Glorious Road, Mt Glorious, 4520 UBD 105 C6 GPS -27.3336, 152.7632

Formed unpaved track, some steps. Rainforest. Brown Cuckoo-Dove, Topknot, Wonga and White-headed Pigeon, Wompoo and Rose-crowned Fruit Dove, Australian King Parrot, Crimson Rosella, Noisy Pitta, Green Catbird, Regent and Satin Bowerbird, Eastern Spinebill, Lewin's Honeyeater, Yellow-throated and Large-billed Scrubwren, Brown Gerygone, Australian Logrunner, Eastern Whipbird, Australian Golden Whistler, Rufous Fantail, Black-faced Monarch, Paradise Riflebird, Pale-yellow and Rose Robin, Russet-tailed Thrush.

🛨 22 Lake Manchester

Lake Manchester Road, Lake Manchester, 4306 IIII 🤨 P UBD 172 01 GPS -27.4901. 152.7454

Unformed tracks and fire trails. Grassland, riparian vegetation, lake, dry woodland. Mountain Biking at Blue Gum Flats. Black Swan, Hardhead, Great-crested Grebe, White-faced Heron, Pacific Baza, Whistling Kite, Comb-crested Jacana, Brown Cuckoo-Dove, Common Bronzewing, Wonga Pigeon, Pheasant Coucal, Channel-billed Cuckoo*, Fan-tailed Cuckoo, Oriental Dollarbird*, Forest Kingfisher, Little Lorikeet, Pale-headed Rosella, White-throated Treecreeper, Black-chinned Honeyeater, Fuscous Honeyeater, Weebill, White-throated Gerygone, Buff-rumped Thornbill, Dusky Woodswallow*, Varied Triller, Varied Sittella, Australian Golden and Rufous Whistler, Rufous and Grey Shrikethrush, Leaden and Restless Flycatcher, Rose Robin*, Eastern Yellow Robin, Silvereye, Red-browed Finch.

23 Shelley Road Park



ోం

22

Lake Manchester Road, Lake Manchester | No UBD. GPS -27.4914, 152.7439 Paddocks, riparian vegetation, woodland, lake to south-east. Adjacent to Lake Manchester to the south with more open vegetation structure. Brown

30 Biami Yumba Park (Fig Tree Pocket)

Ormsby Street, Fig Tree Pocket (access to riverside parkland via Bottecelli Street), 4069 / UBD 198 G2 GPS -27.5386, 152.9675

Facilities are in Biami Yumba Park. The park has a lake and open parkland. The riverbank park is accessed off Botticelli Street adjacent to equestrian centre and has mangroves, riparian vegetation, woodland. Unformed tracks. Hardhead, Intermediate Egret, Little Black and Little Pied Cormorant, Australasian Darter. Little Corella. Pale-headed Rosella.

South

P

31 Mt Ommanev Bushland Reserve

Summit Place, Mt Ommaney, 4074 | UBD 197 G4 GPS -27.5436, 152.9258

Unpaved formed tracks, boardwalk, some hills, Pacific Baza, Rose-crowned Fruit Dove, Australian King Parrot, Spangled Drongo, Rufous Fantail, Spectacled and Black-faced Monarch, Eastern Yellow Robin.

32 Sherwood Arboretum

Jolimont Street, Sherwood 4075 UBD 178 K19 GPS -27.5327, 152.9744

Some paved tracks. Parkland, lakes, riverbank. Magpie Goose, Intermediate Egret, Little Pied Cormorant, Pale-vented Bush-hen, White-headed Pigeon, Australian King Parrot, Little Friarbird, Australian Reed Warbler.

East 🖚 🖬 & 🗶 🛄 🚺 P

₩

60

63

10

KEDRON

BRISBANE

1

36

SUNNYBANK

HILLS

376

9

0

THE GAP

16

KENMORE

OMMANEY

15

14 13

30

34

35

6

SANDGATE

3

38

UPPER

MOUNT

GRAVATT

4

40

CARINDALE

38 Whites Hill Reserve



Boundary Road, Camp Hill, 4152 UBD 181 B8 GPS -27.5091. 153.0773

Walk the bushland east and south of the football fields. Unpaved formed and unformed tracks, hilly. Woodland, dry rainforest, parkland, small water area south of football field. Brown Goshawk, Pheasant Coucal, Sacred Kingfisher, Rainbow Bee-eater, Pale-headed Rosella, Noisy Friarbird, Rufous Whistler, Black-faced Cuckooshrike, Olive-backed Oriole, Leaden Flycatcher, Double-barred Finch.

🛨 39 Minnippi Parklands 🗍 🕂 🔗 🖬 🕹 🛄 🕥 🕑 🚳

Stanton Road West, Tingalpa, Q 4173 UBD 162 B15 GPS -27.4905. 153.1159

Paved and unpaved unformed tracks. Boat ramp. Wetland, lagoon, woodland, grassland, mangroves, parkland. Magpie Goose, Wandering Whistling Duck, Comb-crested Jacana, Latham's Snipe*, Bar-shouldered Dove, Pacific Koel*, Channel-billed Cuckoo*, Oriental Dollarbird*, Grey Shrikethrush, Golden-headed Cisticola.

40 Metroplex Avenue Wetlands

43a (43b

MANLY

45

a



Metroplex Avenue, Murarrie, 4172 | UBD 161 L3 GPS -27.4515, 153.0994

Paved tracks and jetty/pontoon on Brisbane River. Wetland, lake, riparian vegetation, mangroves. Magpie

Goose, Grey Teal, Australasian Grebe, Straw-necked Ibis, Little Pied and Little Black Cormorant, Australasian Swamphen, Dusky Moorhen, Eurasian Coot, Peregrine Falcon, Striated Pardalote, Mangrove Gerygone.

+ 41 Sandy Camp Park



115 Sandy Camp Road, Lytton, 4178 UBD 142 P16 GPS -27.4355. 153.1475 Paved and unpaved formed and unformed tracks. Viewing platform. Lakes, woodland. Magpie Goose, Wandering Whistling Duck, Hardhead, Black-backed Bittern (rare), Little Pied and Little Black Cormorant, Australasian Darter, Eastern Osprey, Spotless Crake, Comb-crested Jacana, Peaceful Dove. Brush Cuckoo*. Variegated Fairywren, Lewin's and Striped Honeyeater, Little Friarbird, White-throated Gerygone, White-breasted Woodswallow, Australian Reed Warbler, Chestnut-breasted Mannikin.

+ 42 Port of Brisbane Lake



Curlew Drive, Port of Brisbane 4178 UBD 144 G16 GPS -27.3909, 153.1703



LAKE

MANCHESTER



28

25

26



Quail, Wedge-tailed Eagle, Brown Goshawk, White-bellied Sea Eagle, Brown Cuckoo-Dove, Wonga Pigeon, Pheasant Coucal, Pacific Koel*, Brush Cuckoo*, Oriental Dollarbird*, Powerful Owl, White-throated Nightjar, Azure Kingfisher, Brown Falcon, Little Lorikeet, White-throated Treecreeper, Scarlet Myzomela (Honeveater). Striped and White-throated Honeveater. Speckled Warbler. White-throated Gervgone, Common Cicadabird, Restless Flycatcher, Rose Robin*, Golden-headed Cisticola, Double-barred Finch, Australian Pipit.

24 Moggill Conservation Park

Chalcot Road, Anstead, 4070 | UBD 175 L20 GPS -27.5353, 152.8562

Unformed tracks and fire trails. Woodland, riparian vegetation. Check this website for any Park Alerts and further site information: https://parks.des.gld.gov.au/parks/moggill

Pacific Baza, Wonga Pigeon, Shining Bronze Cuckoo, White-browed Scrubwren, Brown Thornbill, Grey Shrikethrush, Rufous Fantail, Leaden Flycatcher, Rose Robin*.

25 Anstead Bushland Reserve

🗇 🕂 tt & 🖉 & 🔲 💧 P

398 Hawkesbury Road, Anstead, 4070 | UBD 195 N3 GPS -27.5414, 152.8620 Unpaved formed and unformed tracks. Easy walking. Woodland, grassland. Pacific Baza, Common Bronzewing, Oriental Cuckoo*, Scarlet Myzomela (Honeyeater), White-throated Gerygone, Common Cicadabird, Apostlebird, Rose Robin*.

26 Anstead Bushland Reserve South (SES Reserve)

Hawkesbury Road, Anstead, 4070 | UBD 195 M10 GPS -27.5578, 152.8570 Unformed tracks, paddocks, native plantations, riparian vegetation, small swamps, dam. Plumed Whistling Duck, Brown Quail, Eastern Cattle Egret, White-faced Heron, Black-shouldered Kite, White-bellied Sea Eagle, Oriental Cuckoo*, White-throated Needletail*, White-throated Gerygone, Leaden Flycatcher, Apostlebird, Fairy Martin, Chestnut-breasted Mannikin.

27 Priors Pocket

Priors Pocket Road, Moggill, 4070 | UBD 216 P9 GPS -27.5997, 152.9027

Sealed road and unformed tracks. Farmland, paddocks, remnant bush vegetation, lagoon and farm dam. Plumed Whistling Duck, Royal Spoonbill, Great Egret, White-faced Heron, Black-shouldered Kite, Wedge-tailed Eagle, Brahminy Kite, Channel-billed Cuckoo*, Striped Honeyeater, Yellow-rumped Thornbill, White-winged Triller*, Australian Pipit.

28 Pullenvale Forest Park

Pullenvale Road, Pullenvale, 4069 | UBD 176 H14 GPS -27.5210, 152.8895 Unpaved formed and unformed tracks, boardwalk. Woodland and riparian

vegetation. Peaceful Dove, Pheasant Coucal, Little Lorikeet, Striated Pardalote, White-browed Scrubwren, Eastern Whipbird, Eastern Yellow Robin, Spangled Drongo, Red-browed and Double-barred Finch.

+ 29 Gold Creek Reservoir

Gold Creek Road, Brookfield, 4069 | UBD 136 L14 GPS -27.4624, 152.8830 Unpaved formed and unformed tracks. Woodland, riparian vegetation, remnant rainforest, lake. Australasian Darter, Comb-crested Jacana, Peaceful and Pacific Emerald Dove, Brown Cuckoo-Dove, Australian King Parrot, Pale-headed Rosella, Azure Kingfisher, Olive-backed Oriole, Spectacled and White-eared Monarch, Eastern Yellow Robin, Red-browed Finch.

🛨 33 Oxley Creek Common Sherwood Road, Rocklea, 4106 UBD 179 B20 GPS -27.5352, 152.9931

💼 🕂 👬 & 🕭 🎹 🍊 Р 🗞

Paved and unpaved formed tracks, mostly flat. Canoe-launching pontoon. Mangroves, riparian vegetation, wetland, grassland. Brown Quail, Strawnecked Ibis, Eastern Cattle Egret, Black-shouldered Kite, Pied Stilt, Black-fronted Dotterel, Bar-shouldered Dove, Horsfield's Bronze Cuckoo, Oriental Dollarbird*, Brown Falcon, Superb, Variegated and Red-backed Fairywren, Lewin's and Striped Honeyeater, Black-faced Cuckooshrike, Olive-backed Oriole, Rufous and Australian Golden Whistler, Grey Fantail, Fairy Martin, Golden-headed Cisticola, Silvereye, Chestnut-breasted Mannikin.

34 Cliveden Avenue Reserve

6. P 50

449 Cliveden Avenue, Corinda, 4075 | UBD 199 A7 GPS -27.5509, 152.9915 Unformed track. Canoe launching pontoon. Riparian vegetation, grassland, ephemeral lagoon. Eastern Cattle Egret, Brown Goshawk, Pacific Koel*, Sacred Kingfisher, Striped Honeyeater, Yellow-rumped Thornbill, Black-faced Cuckooshrike. Spanaled Drongo, Mistletoebird

+ 35 Archerfield Wetlands

Bowhill Road, Durack, 4077 | UBD 218 Q3 GPS -27.5863, 152.9911

This is a new parkland and further facilities and parking area near the northern access are to be constructed - refer Brisbane City Council (BCC) - Natural Environment and Water website. A flat, mostly unpaved, track winds through open grassland and woodland, riparian woodland, wetlands, lagoons and tidal creeks. Creek crossings are paved. Track is 4km one way so it can be helpful if more than one birder attends to have a car parked at both the south (Bowhill Road) and northern end of the track. BCC suggests Alban Road until another small car park is included at the northern end. Great Egret, White-faced Heron, Pacific Baza, Buff-banded Rail, Pale-vented Bush-hen, Pheasant Coucal, Oriental Dollarbird*, Rainbow Bee-eater, Australian Hobby, Scaly-breasted Lorikeet, Little Friarbird, White-throated Gerygone, Black-faced Cuckooshrike, Grey Fantail, Australian Reed Warbler, Tawny Grassbird, Golden-headed Cisticola.

36 Toohey Forest Park

Toohey Road, Nathan, 4111 | UBD 200 E1 GPS -27.5368, 153.0418 Contiguous with Griffith University and Mt Gravatt Outlook Reserve. Sandstone area uncommon in Brisbane. Paved and unpaved formed and unformed tracks, some hilly. See BCC Toohey Forest track map. Woodland, heath.

Powerful Owl, Variegated Fairywren, Yellow-faced Honeyeater, White-throated Honeyeater, Striated Pardalote, Grey Shrikethrush, Red-browed Finch.

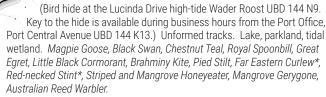
37 Karawatha Forest Park



a) Discovery Centre, Acacia Road, Karawatha, 4117 ÚBD 221 J19 GPS -27.6235. 153.0939

b) Stretton Recreation Reserve (Karawatha) Illaweena Street, Karawatha, 4117 UBD 240 Q7 GPS -27.6418, 153.0701

Paved and unpaved formed and unformed tracks. See BCC Karawatha Forest track map. Woodland, wetland, riparian vegetation. Bar-shouldered Dove, Fan-tailed Cuckoo, Rainbow Bee-eater, White-throated Treecreeper, Scarlet Myzomela (Honeyeater), Eastern Spinebill, Noisy Friarbird, White-throated Honeyeater, Yellow-faced Honeyeater, Spotted Pardalote*, Grey Fantail, Eastern Yellow Robin.



43.Lvtton Wader Roost and Wynnum Boardwalk



a)Wader Roost - Wynnum North Road, Wynnum 4178 UBD 143 F10 GPS -27.4210, 153.1676 b)Boardwalk – Access off Granada Street, Wynnum 4178 UBD 143 G13 GPS -27.4278, 153.1697

These sites are adjoining. Roost is best at high tide. Boardwalk is good on any tide as waders can be seen on the mud flats at low tide. Toilets in Elanora Park, Granada Street. See BCC Bayside Parklands track map. Paved and unpaved tracks and boardwalk. Grassland, mangroves, mudflat. Chestnut Teal, Brown Quail, White-faced Heron, Pied Stilt, Common Greenshank*, Grey-tailed Tattler*, Curlew Sandpiper*, Torresian Kingfisher, Rainbow Bee-eater, Mangrove Gerygone, Grey-crowned Babbler, Tawny Grassbird, Chestnut-breasted Mannikin.

44 Brisbane Koala Bushlands 间 🎮 🔟 🚻 🛃 🦲 🥅 Р 💏

Alperton Road, Burbank, 4156 | UBD 203 D16 GPS -27.5708, 153.1639 Paved and unpaved formed tracks. See BCC Brisbane Koala Bushlands track map. Woodland, wetland, riparian vegetation. White-throated Treecreeper, Noisy Friarbird, Yellow-faced Honeyeater, Scarlet Myzomela (Honeveater), Black-faced Cuckooshrike, Rufous Whistler, Grey Fantail.

45 JC Trotter Memorial Park



Cherbon Street, Burbank, 4156 UBD 203 K7 GPS -27.5502, 153.1772

Unformed tracks. See BCC Brisbane Koala Bushlands track map. Woodland, wetland, heathland, lake. Black Swan, Yellow-billed Spoonbill, Great, Little Pied and Little Black Cormorant, Australasian Darter, White-bellied Sea Eagle, Common Bronzewing, Bar-shouldered Dove, Forest Kingfisher, Little Lorikeet, Yellow-faced and Striped Honeyeater, Striated Pardalote, Blackfaced Cuckooshrike. Rufous Whistler.

Legend

The Project Team's highly recommended sites - chosen for the richest bird watching experiences in Brisbane



*Off-road parking may include a designated car parking area or the availability of off roadside verge parking. Care should be taken when parking on verges adjacent to busy roads

#Sites with access for people with mobility limitations generally means meeting points and picnic areas only. Some places have paved or concreted paths, but this is rare.





్ **†‡**



P ోం

P

P

🥐 ోం